

Isothermal Regional Comprehensive Transportation Plan *Survey Results*

Introduction



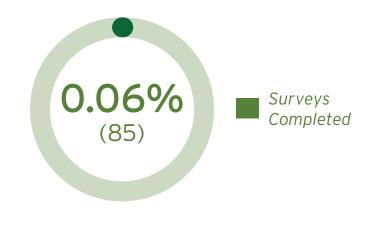
General Information

- 3 Questions + Demographic Questions
- Goal was to be able to complete survey in about 5 to 10 minutes

- Available online through MetroQuest
- Was available in Spanish (no responses)
- Paper copies were available (none returned)

- Survey ran from January through the end of March.

% who responded to the survey (as % of region population):





Format of the Survey

Question 2 - Theme Rankings

Choose from 8 "themes" (very high-level). Rank your top 4.

Question 3 - Your Thoughts

Answer each question on a scale from 1 to 5, where 1 is "not at all/strongly disagree" and 5 is "very much/strongly agree". Questions are broken into 5 sections, based on vehicle mode.

There is no Question 1 (reserved for the survey welcome/introduction).

Question 4 - Map Markers

Click and drag to place (on paper, write where it is) a marker where you have any concerns that are transportation-related within the region.

Choose from 6 marker types.

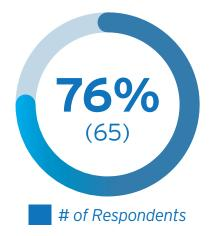
Question 5 - Demographics

Optional age, race and income questions.



Theme Rankings

% who responded to Q2:



Themes:

- Culture & Environment
- Emerging Technologies
- Growth/Development
- Modern Roads
- Public or Private Transit
- Safety
- Shorter Travel Times
- Walking/Biking

Category	Rank	<u># of times</u> ranked in top 4
Safety	1.89	46 (71%)
Public or Private Transit	2.21	38 (58%)
Walking/Biking	2.38	34 (52%)
Emerging Technologies	2.60	10 (15%)
Growth/Development	2.61	38 (58%)
Modern Roads	2.82	33 (51%)
Culture & Environment	2.88	40 (62%)
Shorter Travel Times	2.88	16 (25%)





Your Thoughts

% who responded to Q3:

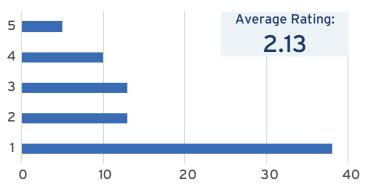


Categories:

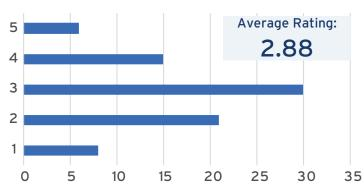
- General Questions
- Roadway
- Pedestrian
- Bicycle
- Transit

General Questions

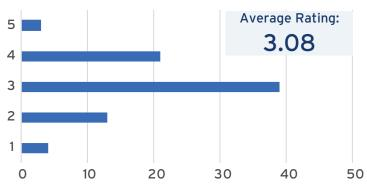
How **easy** is it to move throughout the region without a car?



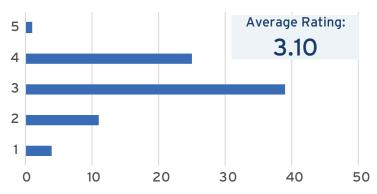
How **congested** are the roads in the region?



How **good** are the roads in the region?



How **safe** are the roads in the region?

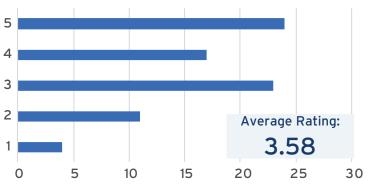




Isothermal Regional Comprehensive Transportation Plan *Survey Results*

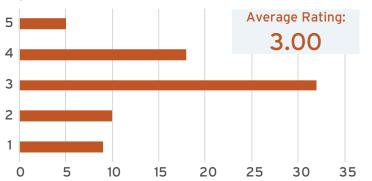
General Questions, cont

How often do you travel between McDowell, Polk and Rutherford Counties?

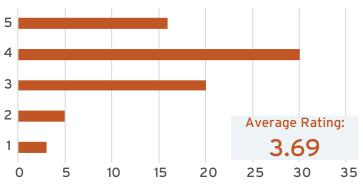


Roadway Questions

How willing are you to live with traffic at peak hours?

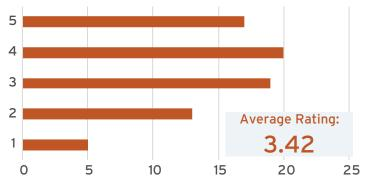


Road improvements are needed, even if they have unavoidable impacts.



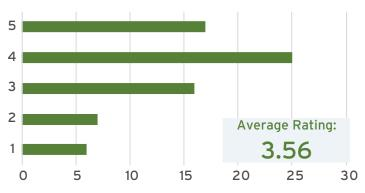


How much are you in favor of widening roads in our region?

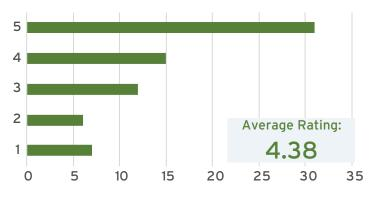


Pedestrian Questions

How much would you support funding pedestrian improvements instead of widening roads?



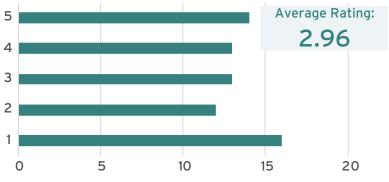
I would be more likely to walk if sidewalks or greenways were available.



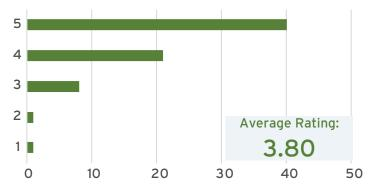


Bicycle Questions

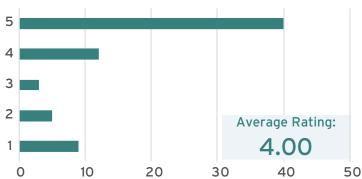
l would be more likely to walk if sidewalks or greenways were available.



We should have more sidewalks, greenways, and crosswalks to be able to move safely across the region.



I would prefer to ride a bike on a greenway or a path outside the road than to ride on the road.



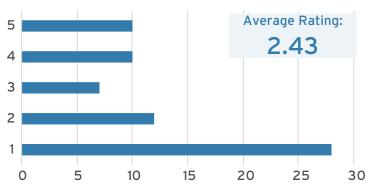


Isothermal Regional Comprehensive Transportation Plan

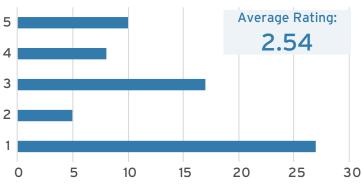
Survey Results

Transit Questions

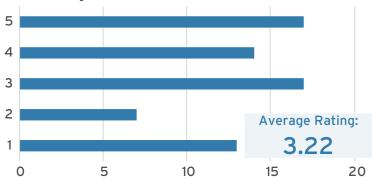
How much do you/would you use ride hailing services like Uber, Lyft, taxis, etc.?



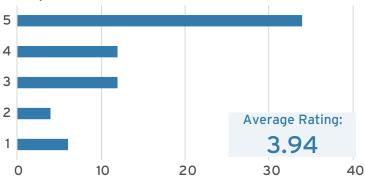
How likely would you be to use public transit?



How likely would you be to support transit expansion instead of road widening?



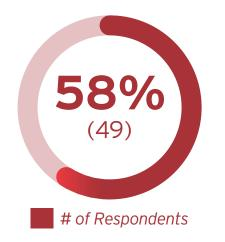
We should expand public transit routes, stops and hours of service.





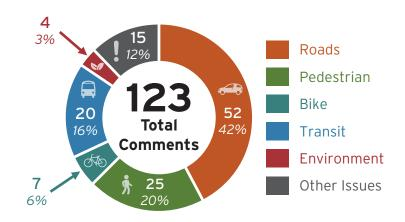
Map Markers

% who responded to Q4:



Categories:

- Roadway
- Pedestrian
- Bicycle
- Transit
- Environment
- Other Issues



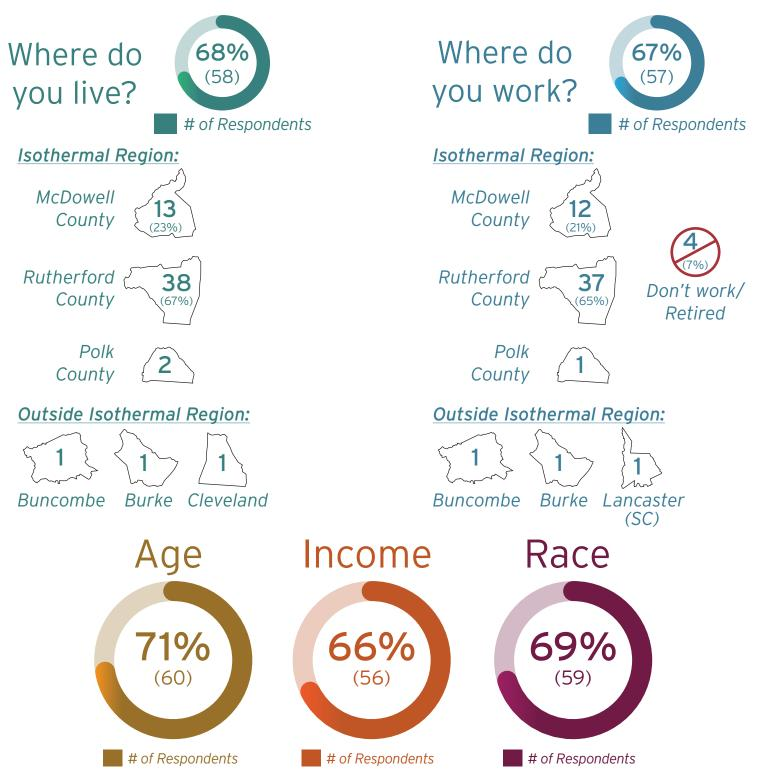
More detailed analysis of the comments is forthcoming.

All comments can be seen on a map at: https://tinyurl.com/isothermalcomments



Demographics

% who answered these demographic questions:

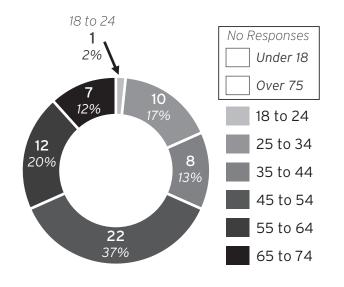


More detail about Age, Income, and Race on the next page.

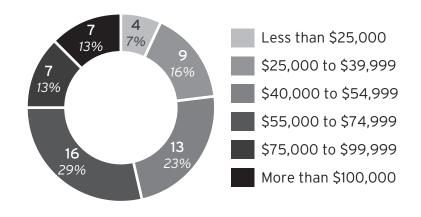


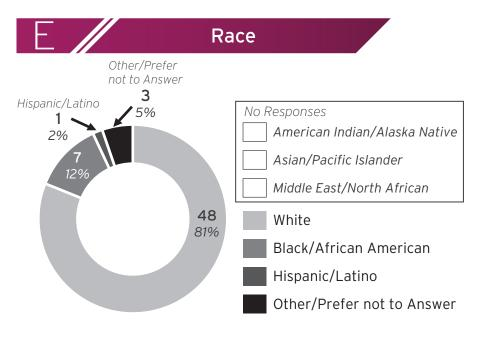
Isothermal Regional Comprehensive Transportation Plan *Survey Results*

Age



Income







Isothermal Regional Comprehensive Transportation Plan

Survey Results